# Science and Conservation to Support Water Quality Trading Program Decisions

Bryan P. Piazza, Ph.D. Director, Freshwater and Marine Science The Nature Conservancy Baton Rouge, LA bpiazza@tnc.org





## Water Quality Trading

### **2.1 Trading Areas**

Trades need to occur within a defined geographic boundary, known as the Trading Area, incorporated into a watershed trading framework, where available, or permit water quality trading plan. Relevant trading documents that define the Trading Area should include both a visual map of the area and general description of the boundaries. Trading Areas must be based on the science of a watershed. A Trading Area helps ensure there are no localized or downstream impacts and that trades do not cause or contribute to a violation of water quality standards.

Trading Areas will be defined by an applicable water quality strategy or TMDL, and in general will be upstream of a point of concern. The point of concern for Louisiana is the Gulf of Mexico which is the ultimate receiving water body of waters of the state. In some cases, to ensure that trades do not result in temporary exceedances above water quality standards, trading will be restricted to upstream of a point of discharge. Trading between basins may be allowable in specific situations where the science supports it. Any watershed trading framework or water quality trading plan needs to analyze the potential for localized impacts and be specific about measures and/or monitoring that will be completed to ensure there are no localized impacts. If a TMDL has already conducted some or all of this analysis, it should be used.

### **Key Terms and Phrases**

"...a visual map of the area."

- "...defined geographic boundary."
- "...based on the science of the watershed."
- "...defined by an applicable water quality strategy or TMDL."
- "Trading between basins may be allowable where the science supports it."
- "...upstream of a point of concern."
- "...analyze the potential for localized impacts."
- "...measures and/or monitoring..."

### **Two Projects to Support Water Quality Trading**

1. The Louisiana Freshwater Assessment and the "Conservation Delivery App."

2. Scoping the Potential for Water Quality Trading in Louisiana.



# Freshwater Network freshwaternetwork.org

# Promoting freshwater conservation by making scientific information available for decision making.

# FRESHWATER NETWORK Dur Work - Innovation Water News Launch Mapping Portal -

#### Welcome to the Freshwater Network

This network provides scientific information to support decision making about freshwater resources in a user-friendly, online mapping system. You can interact with complex scientific data about the status and trends of freshwater resources, use ready-made decision support tools, or create your own, unique tools to meet your needs. From catchments, to watersheds, and even state-wide scales, you have access to a wealth of information about water resources and watersheds.





### **The Louisiana Freshwater Assessment Project**



# Watershed Health

...to provide comprehensive scientific information regarding the status and trends of freshwater supply in Louisiana and the connection of fresh water to coastal resources.

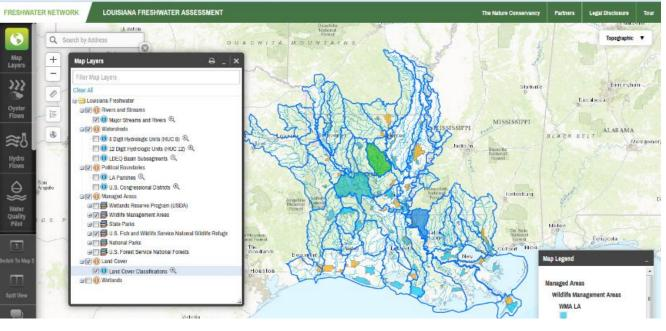


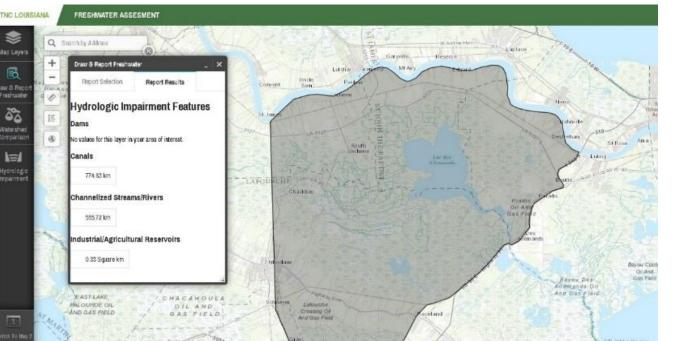
# Surface Flow



# Groundwater

**Coastal Connectivity** 





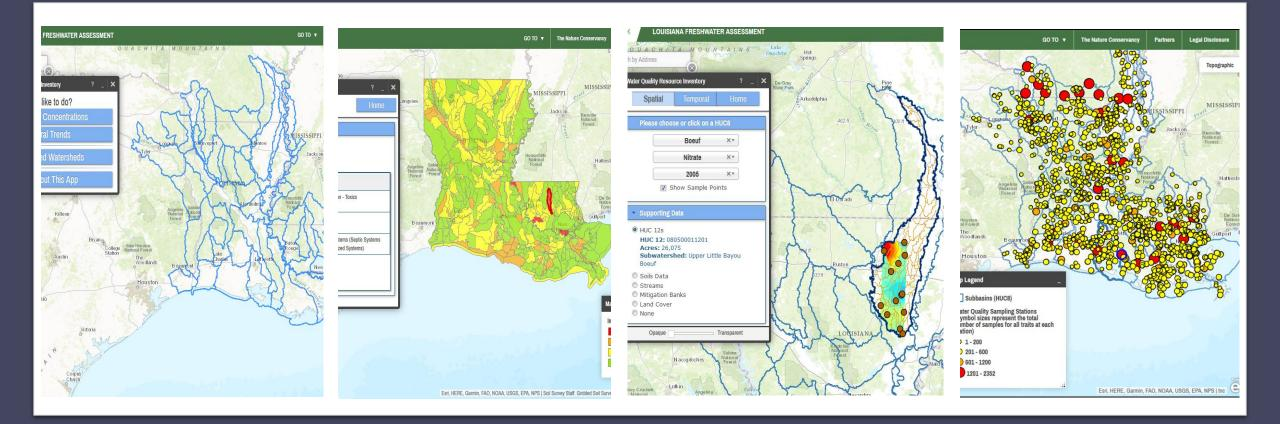
# **Data Mapper and Web Apps**

### • Data Layers

- Comprehensive data layers important to support local and regional landscapes.
  - Examples include:
    - Land Use and Cover
    - Conservation Lands
    - Wetlands
    - Nutrients
    - Groundwater wells and recharge areas

## • Web Apps

- Designed with partners to support decision making.
- Hydrologic Alterations, Surface Flow, Groundwater, Water Quality, Flow-ecology



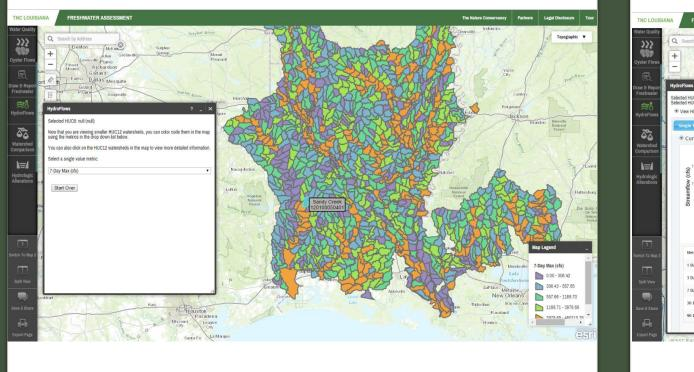
# Watershed Health

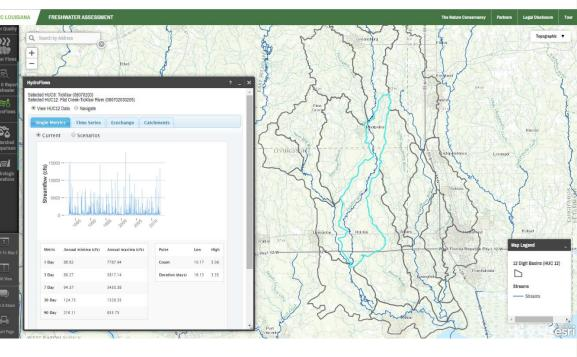
### "Water Quality Resource Inventory" App

• Spatial and Temporal Trends of Water Quality Data.









# **Surface Flow**

## "HydroFlows" App

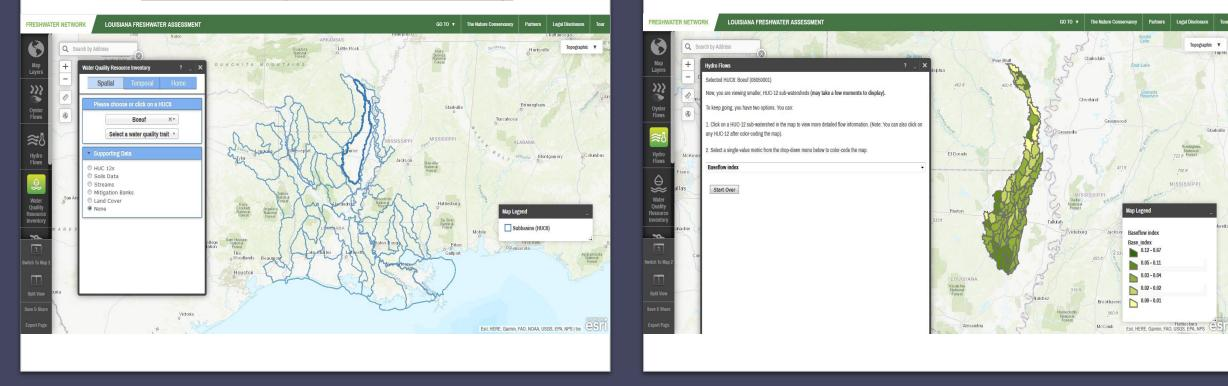
- presents results as maps, flow metrics, and charts.
- Linkage to groundwater models.





**Baton Rouge** 

Area Foundation

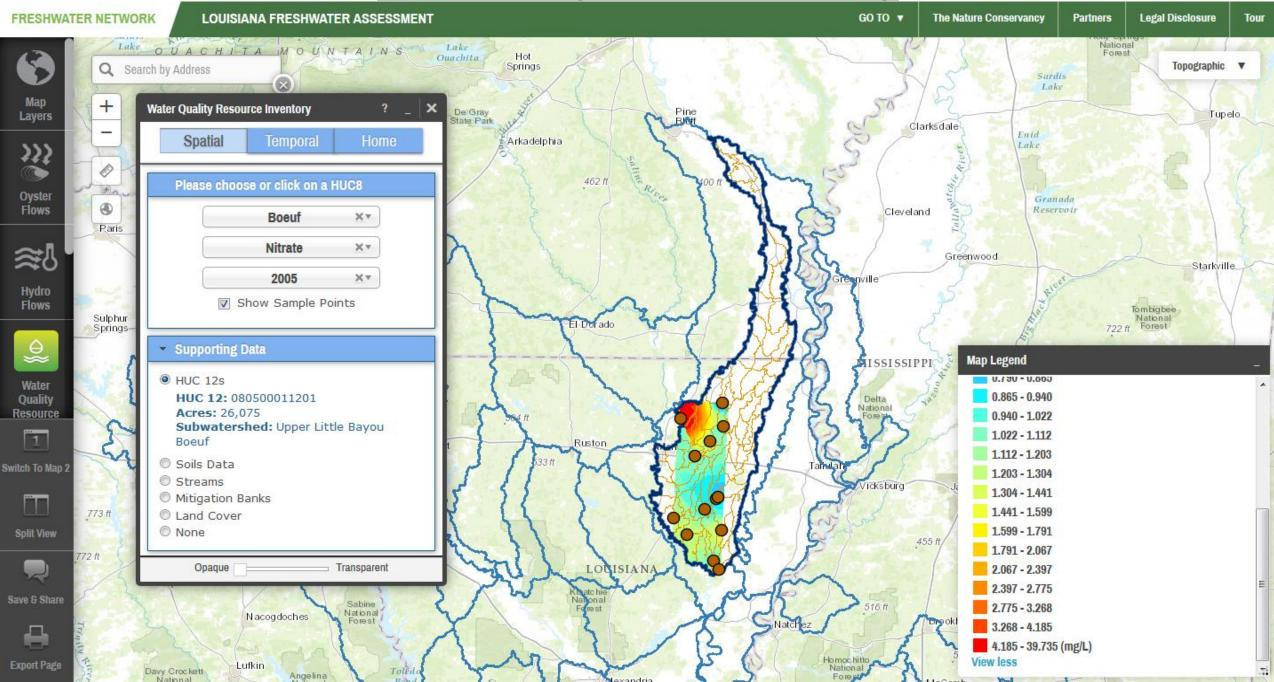


#### Water Quality Resource Inventory

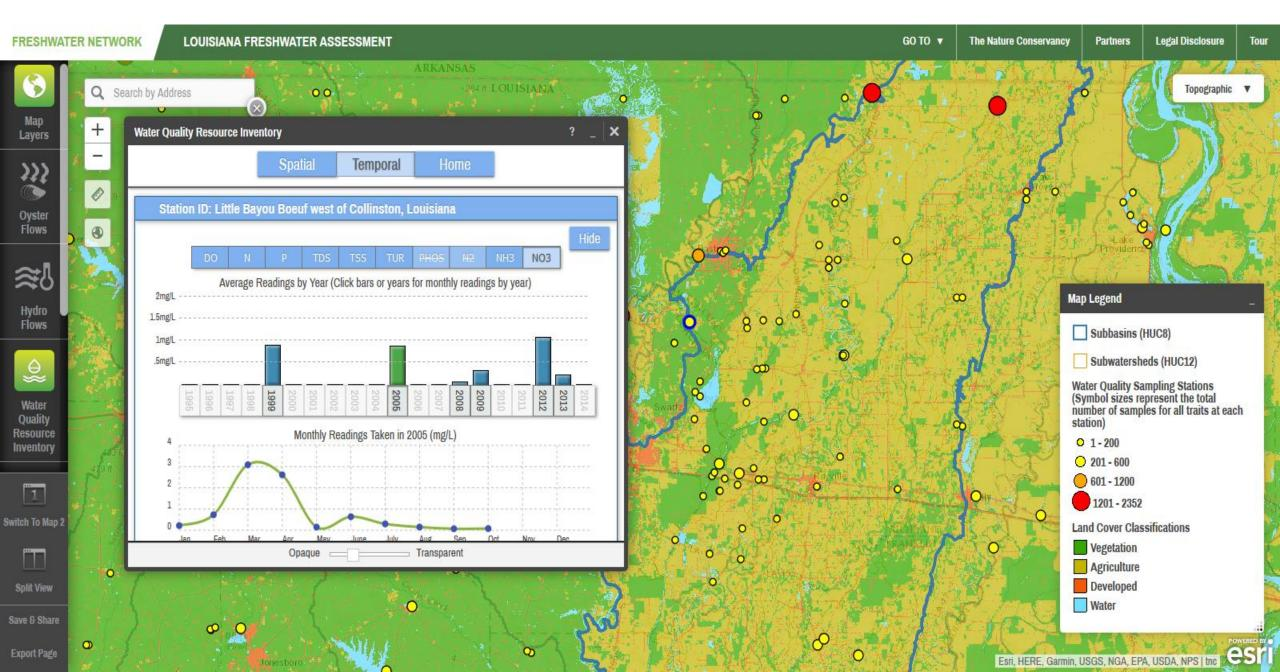
# These apps together can support WQT

#### **HydroFlows**

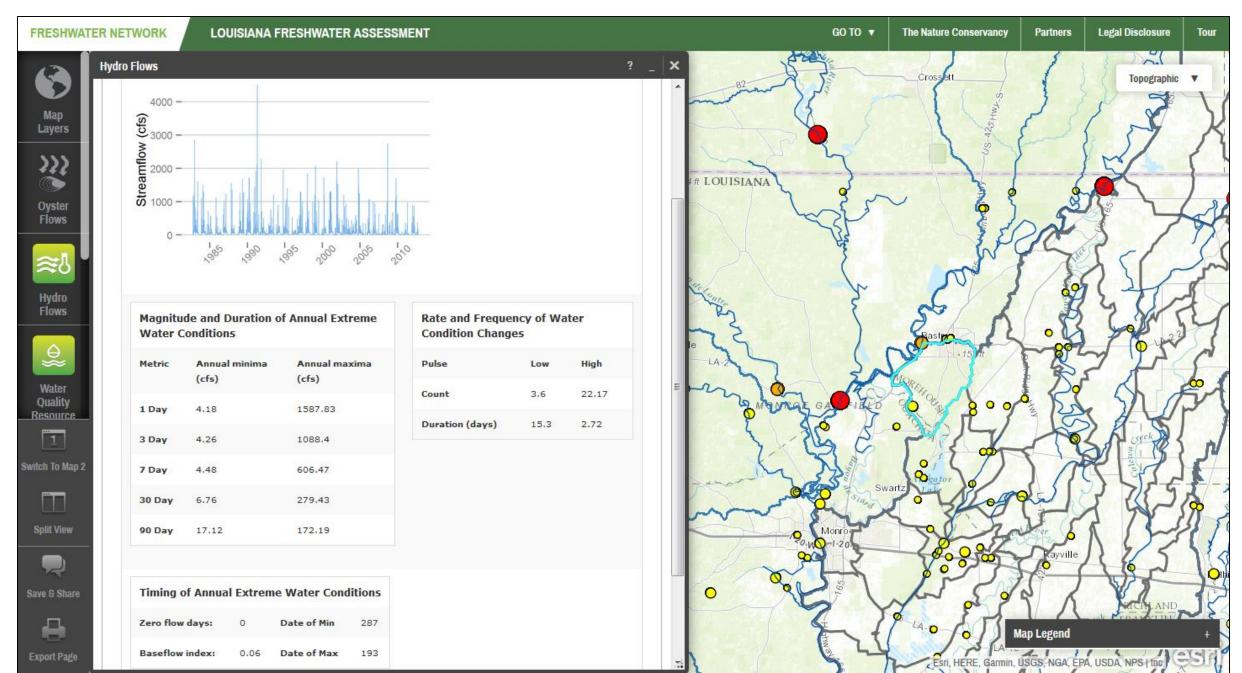
### **Water Quality Resource Inventory**



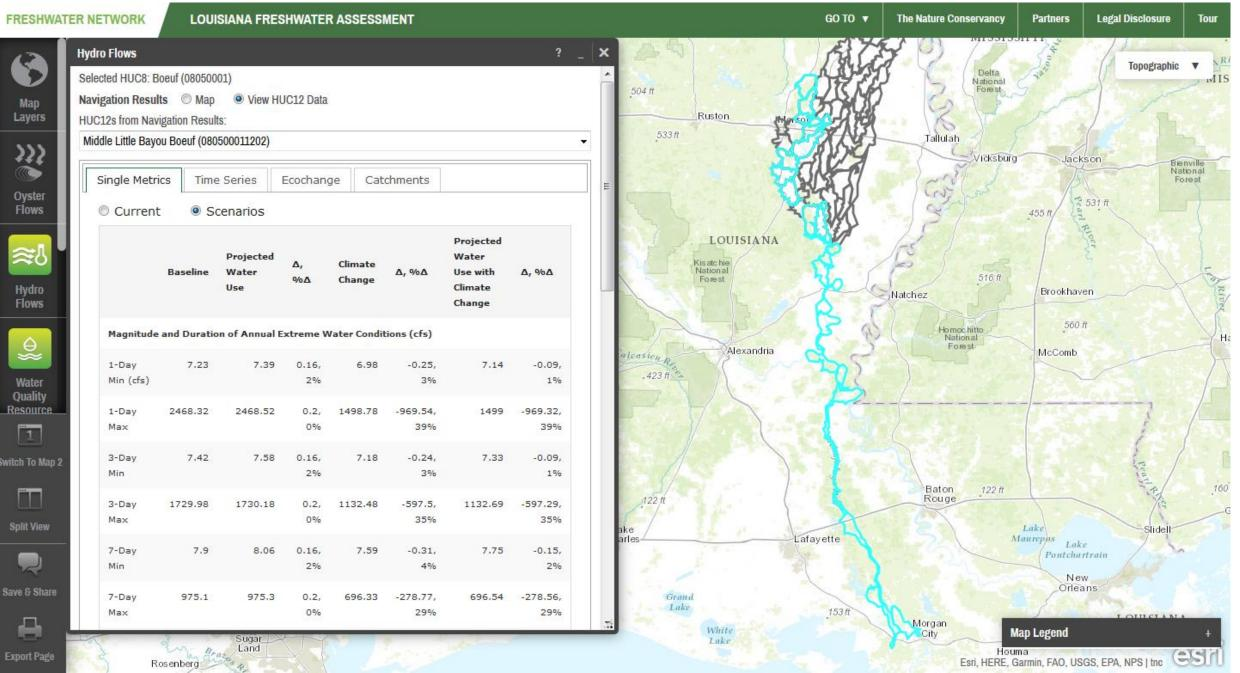
### **Water Quality Resource Inventory**



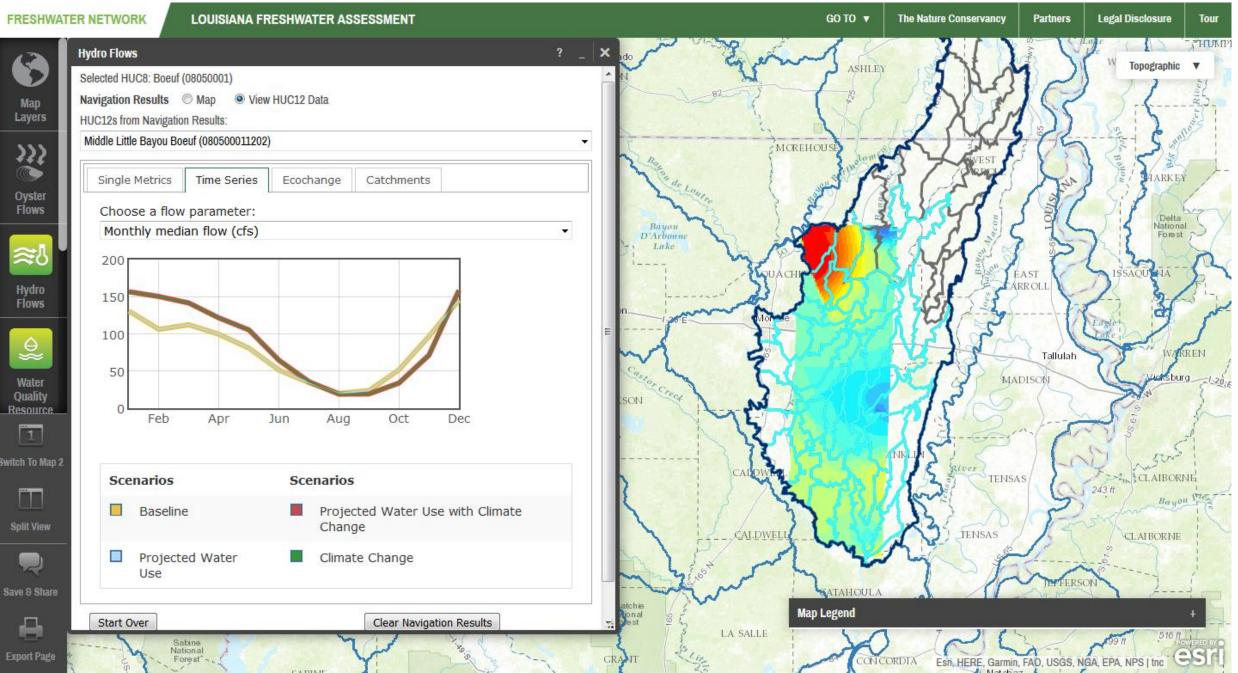
### <u>HydroFlows – flow information and metrics</u>



### HydroFlows - tracking flow networks downstream from hotspots



### <u>HydroFlows – tracking flow networks upstream to hotspots</u>



### <u>Conservation Delivery App – HUC 12 view</u>

Export Page

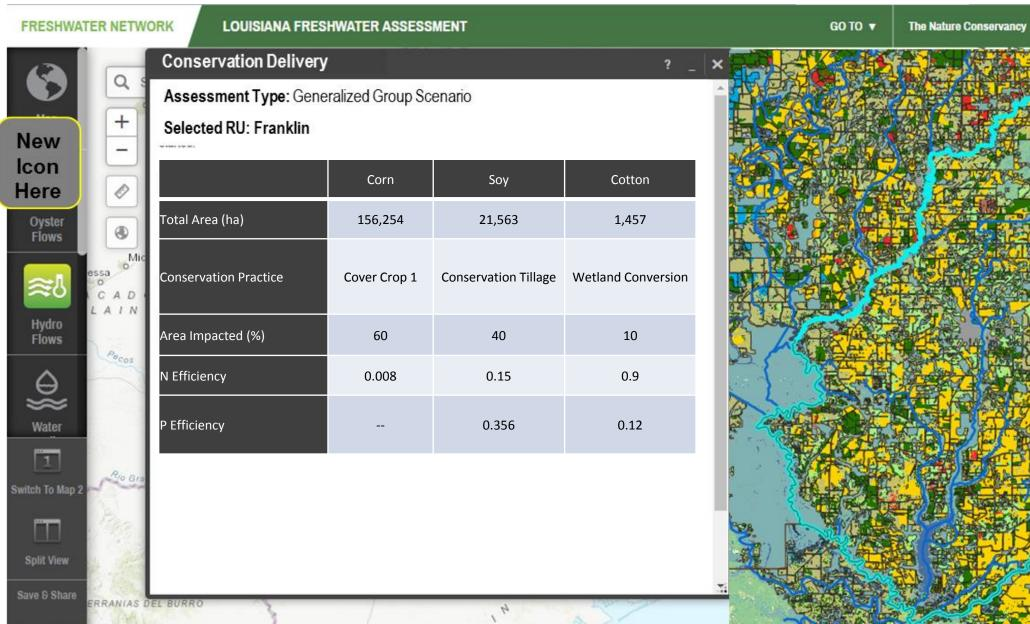


Partners

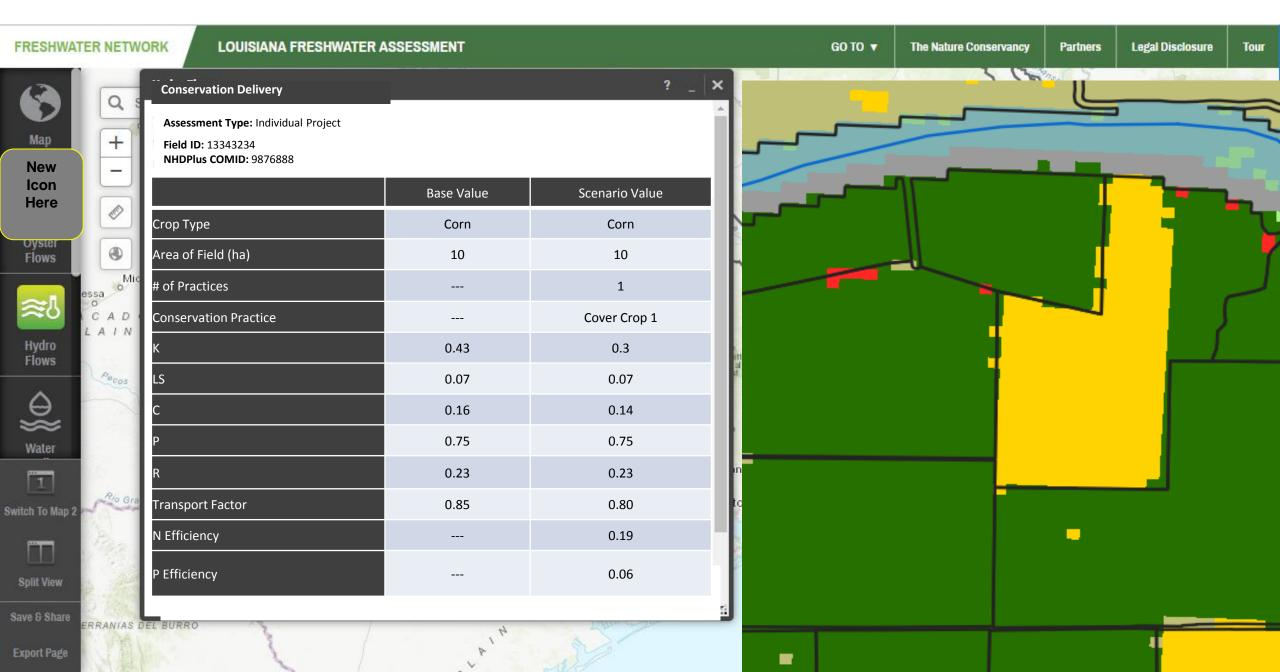


Tour

Legal Disclosure



### **Conservation Delivery App – Field Project View**



# **Scoping the Potential for Viable WQT in Louisiana**

# **1. Technical Feasibility Study**

- Analysis of adoption potential, opportunities and barriers.
- Modeling and analysis of implementation costs, credit supply, and potential ROI.

# 2. On-the-ground Implementation

- 3 restoration scenarios
- Monitoring of nutrient reduction and other ecosystem service benefits

# 3. Industry and Municipal Support to advance WQT.



