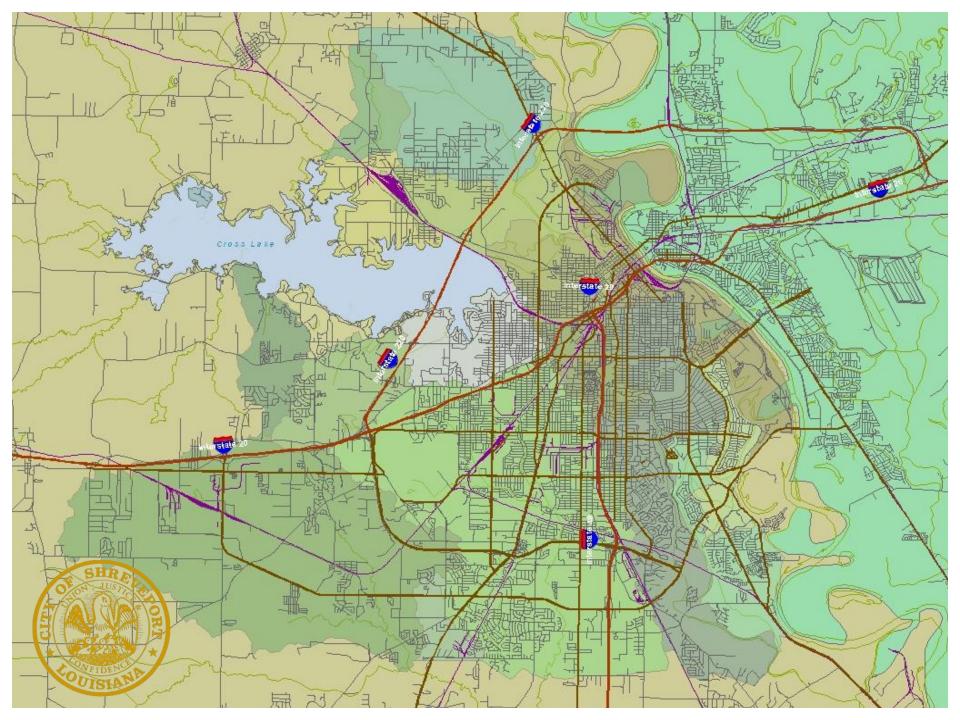
CROSS LAKE WATERSHED MANAGEMENT PROGRAM

Shreveport (Cross Lake in background)



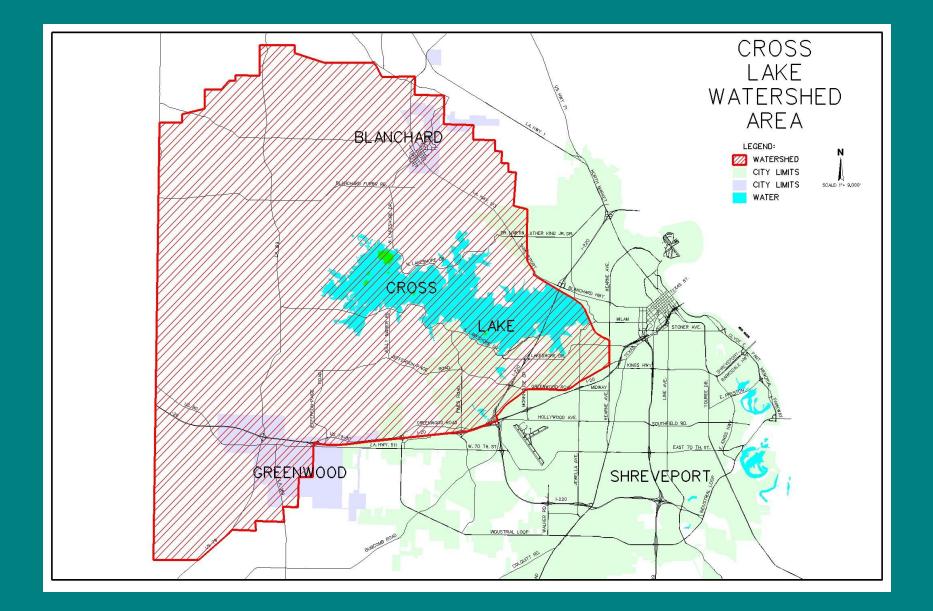


Cross Lake

- Drinking Water Supply Source for Shreveport, BAFB, and surrounding communities
- Major recreational and ecological resource for NW Louisiana







Lake/Watershed Facts

- Lake is shallow, getting shallower
- 13 square miles
- Watershed is 256 square miles
- Relatively little industrial point source pollution
 - Most of the watershed is located outside of the City limits

Cross Lake Watershed Management Program

Began in late 1990s

Citizens Advisory Committee

Management Plan

Components of Plan

Lake/Watershed Characterization

Public Awareness/Education

Implementation

Lake/Watershed Characterization

Bathymetric Map – http://la.water.usgs.gov/pdfs/crosslake.pdf
Limnological Study

Pollutant Loading Study

Land Use

Lake/Watershed Characterization

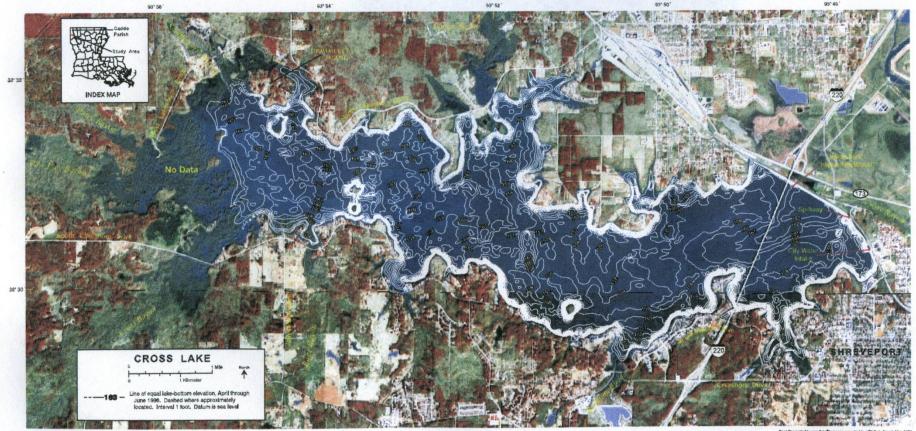


Figure 1. Bathymetry of Cross Lake, Caddo Parish, Louisiana, April through June 1996

Map provided by USGS

Spoi-Thematic Mapper Satellite image provided by GIS Data Depot, May 1999

Lake/Watershed Characterization: Issues

- Sedimentation
- Nutrients
- Bacteria
- Threat of pollution from spills
- Latest concern-non-native aquatic weed growth

Lake/Watershed Characterization: Issues - Sedimentation





Lake/Watershed Characterization: Issues - Nutrients



Lake/Watershed Characterization: Issues - Bacteria

Sewage overflows

Malfunctioning septic systems

Lake/Watershed Characterization: Issues – Threat of Spills

- Highways, streets (I-220)
- Railyard
- Industrial activity
- Oil & Gas well activity



Lake/Watershed Characterization: Issues – Non-native Aquatic Weeds

• Hydrilla

Water Hyacinth

Giant Salvinia



Salvinia




Salvinia on Lake Bistineau



Public Awareness Projects

 Developed interactive CD on the watershed, distributed to all schools

• Newsletters



This is

because d that dr

nt from

partme

OPERATIONAL

Department of Operational Service H. M. Strong, Director City of Shreveport, LA

· Monroe

Cross Lake Warsersh

Baton Rouge

• Lafavette

WHAT IS THE "CROSS LAKE WATERSHED," AND WHY IS IT IMPORTANT? You are receiving this because your address is within the "Cross Lake Wate is the area of land which drains to Cross Lake. In other words address and is not absorbed into the ground will event Lake.


Cross Lake

Shreveport

For this reason, what happed Furthermore, because the lak Shreveport, Barksdale Air Ford happens throughout the water. by nearly a quarter of a million

WHERE IS THE CROSS LAKE W

Two-thirds of the watershed is loc in Harrison County, Texas.



Public Awareness Projects

School projects

• Host all Caddo Parish 5th graders annually

Established interactive kiosk at Sci-Port

Implementation of Plan

 Act 145 of 1990, regular session of Louisiana Legislature

Implementation of Plan: Regulatory Actions

- Comprehensive Watershed Protection
 Ordinance adopted in 2002
 - Adopted pursuant to City's statutory authority
 - Strengthened and clarified City's regulatory authority

Ordinances

- Section 78-344 created new comprehensive watershed protection ordinance
 - Included requirement for land-altering activity permits
- Section 94-191, et seq. established regulations pertaining to private individual sewage treatment systems

Implementation of Plan: Monitoring/Enforcement/Projects

- Monitor tributaries
- Inspect septic systems, USTs, industries
- Oversees vegetation management program
- Review/approve erosion control plans

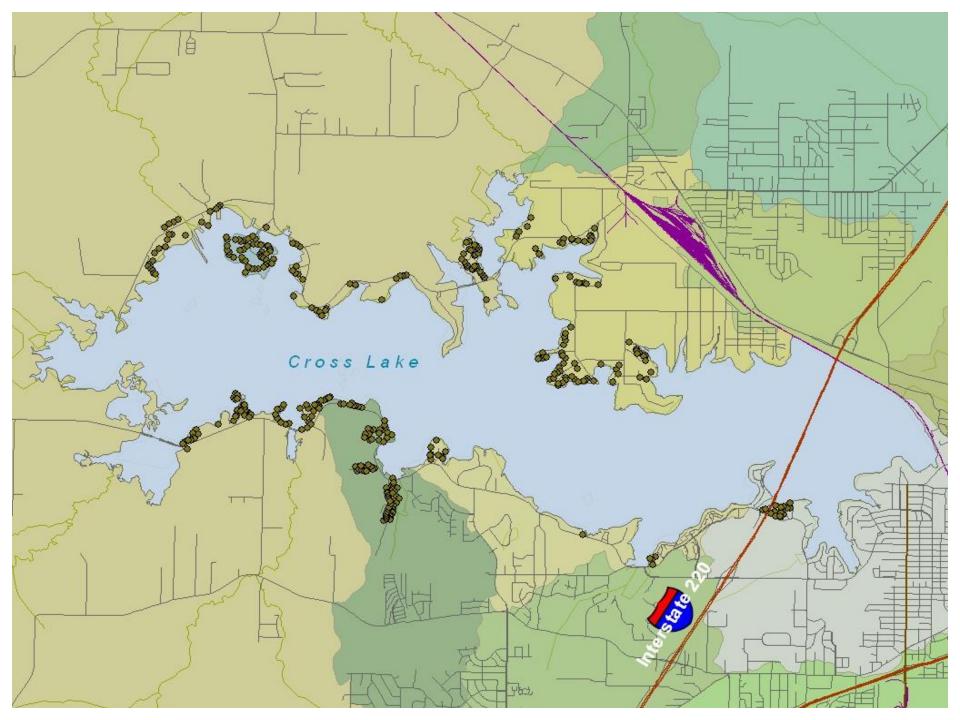
Help From Others!

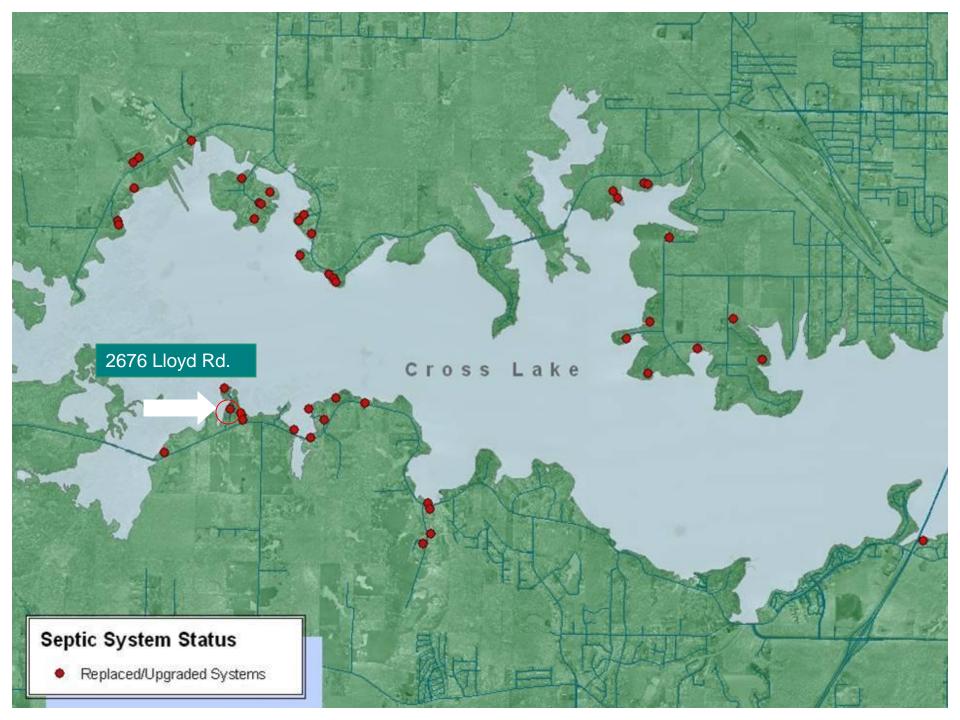
 Shreveport Green's Inland Waterway Cleanup Programs



Residential Sewage Treatment Plant Project

 Received a grant to help improve failing septic systems around the lake





2676 Lloyd Rd.

Before Upgrade:



Location of bleed out from old septic tank.

Fi<u>r</u>st <u>∠</u> <u>L</u>ast Dele<u>t</u>e

Point feature: sewage system

Attribute Name	Value
Date visited	9/11/2006
Time visited	11:16:32 am
Inspector	BJ-JM
Address	2676 loyds rd
Type of system	Septic tank
Brand of system	Other
Other	Contra da la composición de la composicinde la composición de la composición de la composición de la c
Last pumpout (yr)	0
Age of system (yrs)	35
Garbage disposal	no
Maintmance contract	no
Effluent Quality	0
Odor	no odor
Effluent Notes	none
Mech Plant inspect:	
Aearator	n/a
Sprinklers	n/a
Filter	n/a
Timer	n/a
Tank	n/a
Other observations	none
Septic Tank inspect Leaching / Bleedout	
Caving	yes
Excessive/irreg veg	no
Odor	no
Other observations	direct discharge to lake
Inspection Grade	fail
Inspection diade	
Summary Attributes 68% Precisions	
Positions: 1	
Std Deviation: ?	GPS Field
Filename: 2676 Loyd.ssf	Inspection
Status New	Record
Offset <none></none>	

2676 Lloyd Rd.



The failing septic system was also discharging directly into Cross Lake.

2676 Lloyd Rd.

After Upgrade:



Upgraded system to a mechanical plant and removed direct discharge line to Cross Lake.

Quote generated by installer for upgrade totaling \$4,125.00

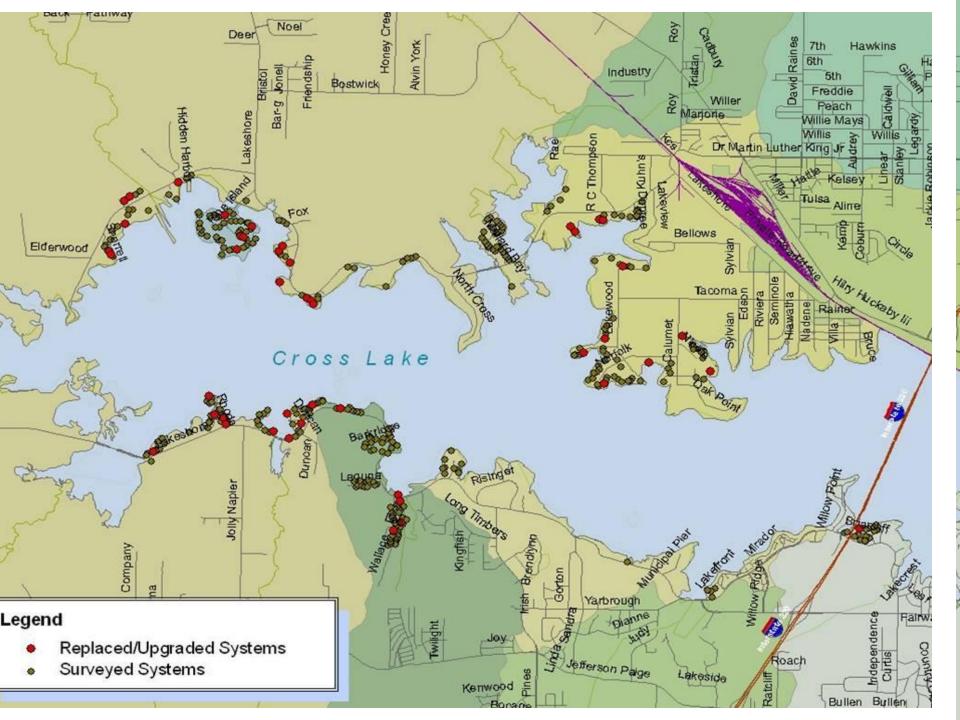
BORDELON SEPTIC SYSTEMS, INC. 11850 MANSFIELD ROAD KEITHVILLE, LA 71047 318-925-0925

MARCH 28, 2007

2676 LLOYD SHREVEPORT, LA

INSTALL 500GPD CAJUN AIRE WITH PUMP, AERATOR AND 3 SPRINKLERS. PUMP AND AERATOR HAVE A 2 YR LIMITED WARRANTY, SPRINKLERS HAVE A 1 YR LIMITED WARRANTY. PUMP OUT EXISTING SEPTIC TANK AND TIE INTO TO BE USED AS PRE-TREATMENT. EXTRA DIRT TO BE HAULED OFF.

TOTAL \$4125.00





1200

NEIL JOHNSON